Boise Project Board of Control

East Madden Lateral Automation



Application for:

WaterSmart Grants: Small-Scale Water Efficiency Projects for FY2020

Funding Opportunity No. BOR-DO-20-F006

March 4, 2020

Submitted by:

Boise Project Board of Control 2465 Overland Road Boise, Idaho 83705-3155

Bob Carter, Project Manager bcarter@boiseproject.org

Phone: 208-344-1141 Fax: 208-344-1437

Table of Contents

Executive Summary3	
Background Data3	
Table 1: Allotment4	
Project Location	
Technical Project Description7	
E.1.1. Evaluation Criterion A—Project Benefits8	
E.1.2 Evaluation Criterion B – Planning Efforts Supporting the Project9	
E.1.3. Evaluation Criterion C—Project Implementation9	
Table 2: Estimated Project Schedule	
E.1.4. Evaluation Criterion D—Nexus to Reclamation	
E.1.5 Evaluation Criterion E – Department of Interior Priorities	
Funding Plan11	
Table 3: Total Project Cost Table12	
Budget Proposal12	
Environmental and Cultural Resources Compliance	
Official Resolution	
Unique Entity Identifier and System for Award Management	
Attachments:	
Proposed Budget – Attachment A	
Official Resolution – Attachment B18	,

March 4, 2020
Boise Project Board of Control
Boise, Idaho
East Madden Lateral Automaton
Canyon County

Executive Summary

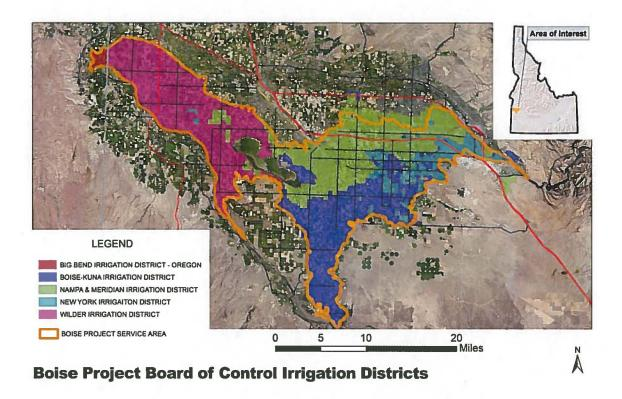
The Boise Project Board of Control (BPBC) submits this application for Funding Opportunity Announcement No. BOR-DO-20-F006 through the WaterSMART Grants: Small-Scale Water Efficiency Projects for Fiscal Year 2020 from the Bureau of Reclamation (USBR). Through this application, the Boise Project Board of Control is seeking \$21,412 in federal funding assistance. The funding will be used to automate one of two manual 36 inch flat sided gates at the headwaters of the East Madden Lateral. The gates will be connected to a Supervisory Control and Data Acquisition system to provide remote sensing and control of the gate operations. The goal of the project is to stabilize and more precisely control flows at the headwaters of the East Madden Lateral to improve efficiency of use of the water in the irrigation system and to prevent loss from spills and over deliveries. The proposed project is expected to begin in August 2020 and continue through to April 2021. The East Madden Lateral is an USBR federal facility, operated and maintained by the Boise Project Board of Control.

Background Data Boise Project Board of Control

The Boise Project Board of Control delivers irrigation water on behalf of five (5) irrigation districts established in the early 20th Century to serve irrigators with waters made possible by the development of the Arrowrock Division of the Boise Project by the United States Department of Interior, Bureau of Reclamation (USBR). The five districts consist of:

- Big Bend Irrigation District (Malheur County, OR)
- Boise-Kuna Irrigation District (Ada and Canyon Counties, ID)
- Nampa-Meridian Irrigation District (Ada and Canyon Counties, ID)
- New York Irrigation District (Ada County, ID)
- Wilder Irrigation District (Canyon County, ID)

BPBC delivers irrigation water to approximately 167,000 acres from both Boise River rights and reservoir storage rights in Anderson and Arrowrock Reservoirs held by the USBR in trust for the Districts. The delivery system comprises of over 1,500 miles of canals, laterals and sub-laterals, more than 10,000 individual structures including headgates and check structures, and is operated by a full time staff of approximately 100 dedicated employees. BPBC currently has 16 automated headwaters and 3 automated check structures. Improvements on the canals and laterals are done on a yearly basis and including but not limited to piping, lining and recleaning.



Approximately 30,000 users are served by BPBC. The major crops irrigated by the Boise Project Board of Control consists of alfalfa hay, wheat, sugar beets, hops, corn, onion, mint, lavender, apples, grapes and pasture. There are also many dairy farms and livestock facilities in the area that use the irrigated grains to feed their animals. Along with the agricultural use, residents in the urbanized areas use water for lawn and garden irrigation. Though the main canals and laterals are open channels, there is a diverse mix of ditches, gravity irrigation pipelines, pressurized pipelines and pressurized sprinkler systems throughout the project.

With the exception of 2017, which followed a high precipitation winter, the water supply does not meet the demand, especially following a low snowpack and precipitation year. With a high agricultural acreage, water conservation is an extreme necessity. When storage water is used for irrigation instead of the natural flow of the Boise River, BPBC sets an allotted amount of water per acre. The following table shows the water allotment for the 2012 to 2019 irrigation seasons:

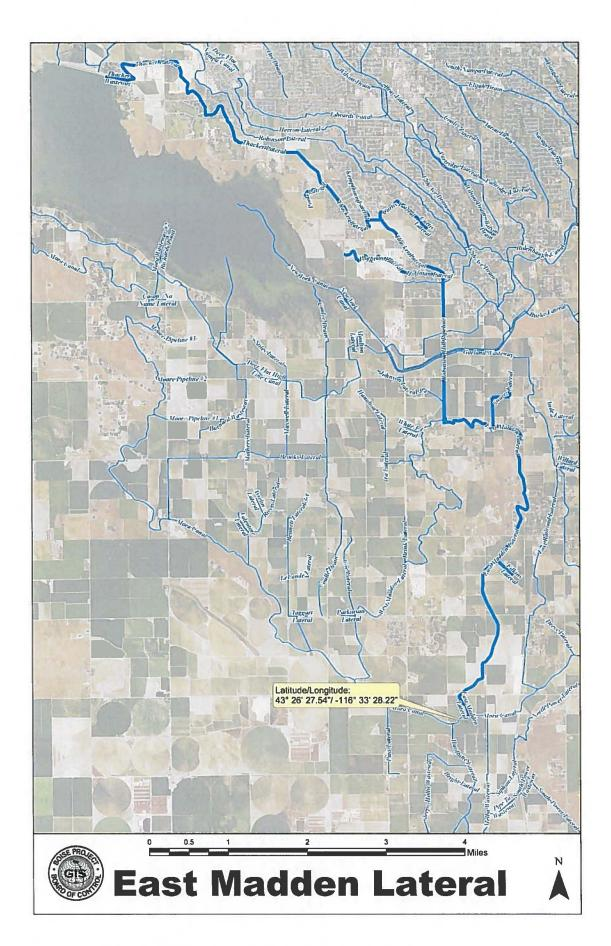
Table 1: Allotment

YEAR	ALLOTMENT (acre feet per acre)	DATE
2012	1.90	August 1
2013	1.00	April 22
	1.40	June 5
2014	2.25	June 18
2015	1.65	April 16
	2.35	June 3
	2.95	June 12
2016	2.60	June 15
2017	2.45	July 14
	2.60	July 26
2018	2.65	June 15
2019	2.70	July 3

The Boise Project Board of Control delivery system begins with the New York Canal, approximately 7 miles southeast of Boise, is over 40 miles long and was designed to deliver a capacity of approximately 2800 cfs of surface irrigation water, with a large portion delivered to Lake Lowell, an off-stream reservoir further downstream. The East Madden carries up to 78 cfs of water to irrigate 2,975 acres, and its 1,479 water users including the laterals and canals that divert off of the East Madden. The East Madden Lateral is 5.5 miles long and becomes the Robinson Hill Pipeline. The Robinson Hill Pipeline is 1.8 miles long at which the headwaters of the Thacker Lateral is located. The East Madden Lateral provides the water for the Thacker Lateral which irrigates 734 acres and is approximately 6.3 miles long.

BPBC was formed to operate and maintain federally financed and owned facilities built under the Reclamation Act of August 30, 1890 and would not exist apart from the efforts of the Federal Government. Its entire history is closely intertwined with the USBR. It was created by the forerunner of the USBR to operate and maintain the federal facilities constructed as part of the Boise Project on behalf of the five irrigation districts established as part of the Boise Project. Irrigation of the lands that BPBC serves would not be possible without the reservoir storage made possible by the Arrowrock and Anderson Ranch reclamation projects.

BPBC has been the recipient of several grants from the Bureau of Reclamation including most recently a grant in 2016 to replace 300 lineal feet of lining in the New York Canal near Roosevelt Street, 2017 for Automation of the Platt & Miller Checks, in 2018 for the Automation on the Deer Flat Low Line #3 and in 2019 the New York Lining Phase 6, replacing 600 feet of lining.



Project Location

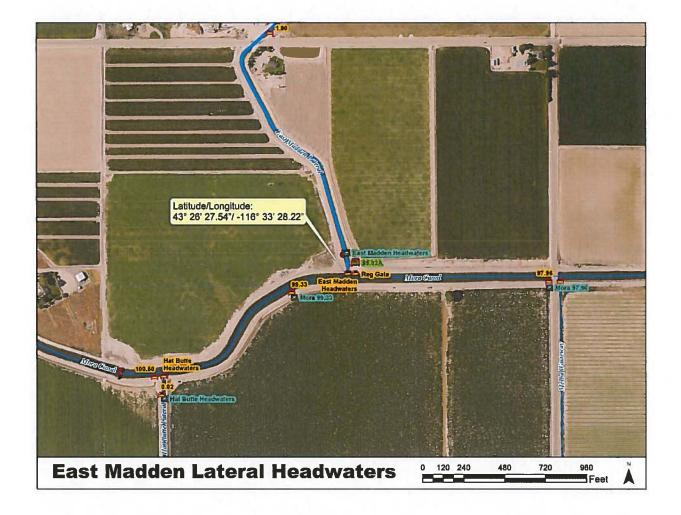
The headwaters of the East Madden is located in Canyon County, Idaho, south of Nampa. The project latitude is 43°26"27.54"N and longitude is -116°33'28.22"W.

Technical Project Description

The proposed project consists of installing automation on the headwaters of the East Madden Lateral. The East Madden headwaters currently consists of two 36 inch manually operated flat side gates. The project proposes to automate one of the existing flat side gate and install a walkway with a handrail for safety. The gate will be connected to a Supervisory Control and Data Acquisition system which provides around the clock remote sensing of the headwaters.

The goal of the project is to allow BPBC to maintain a constant water level on the East Madden Lateral, assisting in accurate deliveries both above and below the structure therefore eliminating over deliveries, the need for carrying water, losses from spills with an improvement to response time if the water levels change unexpectedly. Changes to the height of the gates are currently done manually twice daily, dependent on the number of deliveries scheduled for the next day. By automating the East Madden, this will eliminate the need for a ditchrider and/or nightrider to make those changes.

Project planning, procurement and coordination efforts are scheduled to begin in August, 2020. Shop fabrication of mounting frames, supports, walkway with a safety rail and gates will take place in November and December. Field installation of the motors, stems, mounting frames, supports and walkway will begin in March 2021. Programming, calibration of the communications, and final testing will be completed after the start of the 2021 irrigation season, approximately April 1, 2021.



E.1.1. Evaluation Criterion A—Project Benefits

Describe the expected benefits and outcomes of implementing the proposed project.

The installation of automation of the East Madden Lateral allows BPBC management to make necessary changes to the height of the gate levels due to increase/decrease in water deliveries, obstructions or problems, and to monitor the water elevations and the changes. Therefore conserving water and making the conserved water available to waterusers for irrigation. Safety is also a benefit with the installation of a new walkway and handrail.

- What are the benefits to the applicant's water supply delivery system?
 - There are many benefits to the water supply delivery system: supplies irrigation water to farmers for crop production and to the urbanized areas for lawns and gardens.
- Extent to which the proposed project improves overall water supply reliability
 With the installation of automation, this project allows BPBC management to monitor
 water elevations, prevent over deliveries, and be notified immediately when conditions
 change, i.e. high flow condition, low flow condition, obstruction or problem, loss of line
 power, which will allow water conserved to be used as intended, irrigation.
- The expected geographic scope benefits from the proposed project (e.g., local, subbasin, basin)

The expected geographic scope benefits from the proposed project will affect the entire Boise Project Board of Control service area. As water levels in the East Madden Lateral are maintained at appropriate levels for deliveries downstream, the proposed project will assist in preventing over deliveries, allowing for an increase in water conservation and water to remain in the reservoirs until needed.

• Extent to which the proposed project will increase collaboration and information sharing among water managers in the region

This project does increase collaboration and information sharing among the five irrigation districts the BPBC delivers water for on their behalf. Each district has at least one member on the Board of Directors.

• Any anticipated positive impacts/benefits to local sectors and economies (e.g., agriculture, environment, recreation, tourism)

Water conservation has a positive impact and benefits everyone within the Boise Project service area. The local farmers will receive the benefit of having more water available for irrigation. With boating and fishing on the Arrowrock, Anderson and Lucky Peak Reservoirs, along with Lake Lowell, the recreationists will receive the benefits of the conserved water remaining in the reservoirs and the lake, which also benefits the local economy and tourism.

E.1.2 Evaluation Criterion B – Planning Efforts Supporting the Project

Describe how your project is supported by an existing planning effort.

• Does the proposed project implement a goal or address a need or problem identified in the existing planning effort?

The BPBC adopted a Water Conservation Plan in 2010. This plan addresses installation of appropriate water measurement devices to assure water is not being lost to excess deliveries. This project implements a portion of the Project's Water Conservation Plan, Objective #4.

• Explain how the proposed project has been determined as a priority in the existing planning effort as opposed to other potential projects/measures

The East Madden is one of the largest diversion off of the Mora Canal with a capacity of 78 cfs and delivers irrigation water for over 2,975 irrigated acres, including the laterals and canals which are diverted off of the East Madden. Boise Project began automating various sites throughout the service area in 2009, beginning with the headwaters of the New York Canal the largest canal in the BPBC system. Boise Project currently has 22 automated sites.

E.1.3. Evaluation Criterion C—Project Implementation

• Describe the implementation plan for the proposed project. Please include an estimated project schedule that shows the stages and duration of the proposed work, including major tasks, milestones, and dates.

The preparation for the project will begin in August 2020 before the end of the irrigation, with planning, environmental study, and procurement of materials by October 2020. Fabrication of the mounting frames, security box, battery box, gate and walkway with a safety rail will be done off-site during the winter in November-December. Once fabrication is complete, the actuator, walkway, safety rail, gate and electrical mechanics, will be installed on site in early Spring 2021. Integration into the existing SCADA program will begin by March 2021 with final testing to be completed after the start of the 2021 irrigation season.

Table 2: Estimated Project Schedule

Planning and coordination	August 2020
Environmental Study & Clearance	September 2020
Procurement	October 2020
End of Irrigation Season	Mid-October 2020
Fabrication of mounting frames, supports,	November – December 2020
walkway, safety rail and gates	
Field installation of gates, walkway and	February 2021 – March 2021
electrical work	
Install stilling well	March 2021
SCADA integration	March 2021
Final Testing & Site Operational	April 2021
Beginning of Irrigation Season	April 2021

• Describe any permits that will be required, along with the process for obtaining such permits.

With the project site entirely within BPBC and USBR facilities and easements, no permits are required.

• Identify and describe any engineering or design work performed specifically in support of the proposed project.

BPBC will design and fabricate the new gates along with installing a walkway with a handrail for safety.

- Describe any new policies or administrative actions required to implement the project.

 There are no new policies or administrative actions required to implement the project.
- Describe how the environmental compliance estimate was developed. Have the compliance costs been discussed with the local Reclamation office?

 The environmental compliance estimate was received from the local Reclamation office.

E.1.4. Evaluation Criterion D—Nexus to Reclamation

- How is the proposed project connected to a Reclamation project or activity?

 The irrigation districts served by the BPBC are parties to repayment agreements pursuant to the Water Supply Act of 1958 and thus are obligated under Section 210 to the Reclamation Reform Act of 1982 to plan and implement water conservation measures.
- Does the applicant receive Reclamation project water?

 Yes, BPBC receives the majority of its water from the reservoir storages in Arrowrock and Anderson Ranch reservoirs and Boise River water rights.
- Is the project on Reclamation project lands or involving Reclamation facilities? Yes, the East Madden is a Reclamation facility.
- Is the project in the same basin as a Reclamation project or activity?

 Yes, the East Madden is located in the Boise River Basin, a Reclamation project.
- Will the proposed work contribute water to a basin where a Reclamation project is located? Yes, the conserved water will remain in the Boise River Basin.

• Will the project benefit any tribe(s)?
No, there are no Indian tribes in this area.

E.1.5 Evaluation Criterion E – Department of Interior Priorities

- 1. Creating a conservation stewardship legacy second only to Teddy Roosevelt
 - a. Utilize science to identify best practices to manage land and water resources and adapt to changes in the environment.

The proposed project will utilize science by installing automation to the existing SCADA program to operate the gates. This state of the art automation will allow management to monitor and control the water levels at the structure, conserve water from over deliveries, and conserve in vehicle fuel and manpower by eliminating the need to travel to the structure to manually make adjustments. The SCADA system will immediately notify management of any sudden or unexpected changes in the water and/or gate levels, allowing for a quick response time to prevent flooding and property damage.

- 5. Modernizing our infrastructure
 - b. Support the White House Public/Private Partnership Initiative to modernize U.S. infrastructure.

The proposed project will use the most modern, up to date equipment, both hardware and software, to keep the water levels at the appropriate levels and reduce the amount of water loss due to incorrect gate heights in an effort to conserve water.

Reclamation Priorities

3. Leverage Science and Technology to Improve Water Supply Reliability to Communities As stated above, the proposed project will use the most modern, up to date equipment, both hardware and software to keep the water levels at the appropriate levels to insure water delivers are made correctly and timely and to be notified immediately in a sudden increase or decrease of water levels due to a breach.

Funding Plan

Please identify the sources of the non-Federal cost share contribution for the project, including:

- Any monetary contributions by the applicant towards the cost-share requirement and sources of funds (e.g. reserve account, tax revenue, and/or assessments)
 - Non-Reclamation funding for the proposed project comes from the five irrigation districts served by BPBC. Authorization for this funding is made by the Board of Directors of BPBC, which endorses and supports this grant proposal as evidenced by the Official Resolution included in this application. As taxing authorities, the irrigation districts are legally enabled to assess the users in their districts for the costs of operations, maintenance and improvements. Idaho State Code grants, in considerable detail, the ways in which districts may make such assessments and the ramifications for taxpayers who become delinquent.
- Any costs that will be contributed by the applicant:
 - BPBC is seeking a 50/50 share-cost all expenses with funding of this application. Please see the proposed budget for all costs.
- Any third party in-kind costs (i.e. goods and services provided by a third party):

BPBC is not seeking any third party in-kind costs

• Any cash requested or received from other non-Federal entities

No assistance from any other non-Federal entities is being sought.

• Any pending funding requests (i.e. grants or loans) that have not yet been approved, and explain how the project will be affected if such funding is denied.

No other funding requests have or will be requested for this project.

Table 3: Total Project Cost Table

Funding Sources	Funding amount
Costs to be reimbursed with the Federal Funding	\$21,412
Costs to be paid by the applicant	\$21,412
Value of third party contributions	\$ 0
TOTAL PROJECT COST	\$42,824

Budget Proposal

The proposed budget for this project is presented in Attachment A. The budget established for this project is based on a similar project performed in the Fall/Winter of 2019/2020.

Budget Narrative

Salaries & Wages

The following key personnel from BPBC will be charging time on this project:

- ➤ Rick Martin, Hydromaster will oversee, procure materials, program and test the automation and manage the project
- ➤ Derek Fitzwater, Foreman will assist the Hydromaster and supervise the laborers and equipment operators.
- > BPBC full time laborer will provide the bulk of the labor for this project.
- A 2% pay increase is projected effective January 1, 2021
- > Reporting requirements: 20 hours
- As required by the FOA, this certifies the labor rates include in the budget proposal represent the actual labor rates as of February 2020.

Fringe Benefits

Fringe benefits include payroll taxes, health insurance and retirement.

Payroll taxes – Social Security/Medicare: 7.65%

Retirement: 11.94%

Health Insurance: 2020: \$735.38 a month; 2021: \$769.33 a month (projected)

Equipment

The following equipment owned and operated by BPBC, will be required for this project:

2011 Caterpillar Mini-Rubber Track Excavator Trailmax trailer 2017 Ford 1Ton Pickup

Materials and Supplies

Procurement of materials will begin in August 2020. Prices used in this proposal are based on a similar project done in the Fall/Winter of 2019-2020. An itemized list is provided in the proposed budget in Attachment A.

Contractual

None

Third-Party In-Kind Contributions

None

Environmental and Regulatory Compliance Costs

As the proposed project is entirely in the existing canal and its easements, and with minor ground disturbance, environmental costs are expected to be very minimal. Based upon discussion with the local Bureau of Reclamation office, \$6500 will be budgeted to cover Environmental and Regulatory Compliance Costs.

Other Expenses

A 5% Contingency Cost of Materials has been added due to rising material costs. This is based on past projects of similar jobs.

Indirect Costs

None

Environmental and Cultural Resources Compliance

Will the proposed project impact the surrounding environment (e.g., soil [dust], air, water [quality and quantity], animal habitat)? Please briefly describe all earth-disturbing work and any work that will affect the air, water, or animal habitat in the project area. Please also explain the impacts of such work on the surrounding environment and any steps that could be taken to minimize the impacts.

Modification of the headwaters will have minimal earth disturbing construction and have little effect to the surrounding environment. All construction activities, including welding, will be located within the canal and/or easements. The project will take place after the completion of the 2020 irrigation season when temperatures are lower and increased precipitation levels will help reduce the potential of dust. Should dust become an issue, BPBC will apply water applications to ensure dust abatement.

- Are you aware of any species listed or proposed to be listed as a Federal threatened or endangered species, or designated critical habitat in the project area? If so, would they be affected by any activities associated with the proposed project?

 There are no known endangered or threatened species in the project site.
- Are there wetlands or other surface waters inside the project boundaries that potentially fall under Clean Water Act (CWA) jurisdiction as "Waters of the United States?" If so, please describe and estimate any impacts the proposed project may have.

 Wetlands are not present within the vicinity of the proposed sites.
- When was the water delivery system constructed? The water delivery system was constructed in 1908.
- Will the proposed project result in any modification of or effects to, individual features of an irrigation system (e.g., headgates, canals, or flumes)? If so, state when those features were constructed and describe the nature and timing of any extensive alterations or modifications to those features completed previously.

Some minor modifications will occur to the structure, with the installation of the automation and a walkway with a handrail for safety. The current structure will remain intact.

• Are any buildings, structures, or features in the irrigation district listed or eligible for listing on the National Register of Historic Places?

There are no buildings, structures or features listed or eligible for listing on the National Register of Historic Places in the project site.

- Are there any known archeological sites in the proposed project area? There are no archeological sites within the project area.
- Will the proposed project have a disproportionately high and adverse effect on low income or minority populations?

No, the project will not have any effect on any population.

• Will the proposed project limit access to and ceremonial use of Indian sacred sites or result in other impacts on tribal lands?

The project site is not within tribal lands.

• Will the proposed project contribute to the introduction, continued existence, or spread of noxious weeds or non-native invasive species known to occur in the area?

The proposed project sites will not contribute to the introduction, continued existence, or spread of noxious weeds or non-native invasive species known to occur in the area.

Official Resolution

The Board of Directors of the Boise Project Board of Control met on February 5, 2020 at which the Official Resolution was approved and signed by the Chairman of the Board. See Attachment B.

Unique Entity Identifier and System for Award Management

The BPBC is registered with System for Award Management (SAM). The Unique Entity Identifier is 085321768. Registration in SAM will remain active.

BUDGET PROPOSAL - EAST MADDEN	LATE	RAL ALITOMATII	ON - Boise P	roject Board of	Contro	nl .
DODGET THOT GOTTE ET ST. WINDBERG			mputation	roject Board or	CONTRAC	
Budget Item Description		\$/Unit	Unit	Quantity		Total Cost
SALARIES AND WAGES					T	
2020						
Rick Martin, Project Manager	\$	29.46	hr	4	\$	117.84
Derek Fitzwater, Foreman	\$	21.66	hr	16	\$	346.56
Laborer	\$	20.16	hr	16	\$	322.56
<u>2021</u>						
Rick Martin, Project Manager	\$	30.04	hr	6.5	\$	195.26
Derek Fitzwater, Foreman	\$	22.09	hr	40	\$	883.60
Laborer	\$	20.77	hr	40	\$	830.80
Reporting Requirements	\$	23.40	hr	20	\$	468.00
Subtotal - Salaries & Wages FRINGE BENEFITS		1	1	142.5	\$	3,164.62
2020					+	
	\$	10.03	hr	4	\$	40.12
Rick Martin, Project Manager Derek Fitzwater, Foreman	\$	8.50	hr	16	\$	136.00
Laborer	\$	8.24	hr	16	\$	131.84
2021	٠	0.24	111	10	7	131.04
Rick Martin, Project Manager	\$	10.33	hr	6.5	\$	67.15
Derek Fitzwater, Foreman	\$	8.77	hr	40	\$	350.80
Laborer	\$	8.51	hr	40	\$	340.40
Reporting Requirements	\$	8.99	hr	20	\$	179.80
Subtotal - Fringe Benefits	-	3.33		142.5	1	1,246.11
EQUIPMENT			1		1	-,
2011 Cat Crawler Mini-Excavator Model 304D	\$	13.13	hr	3	+	39.39
Trailmax Trailer	\$	4.47	hr	3	+	13.41
2017 Ford F350	\$	21.13	hr	3	1	63.39
Subtotal-Equipment					\$	116.19
MATERIALS			1			
Data Logger CR1000	\$	1,700.00	ea	1	\$	1,700.00
Pressure Transducer	\$	857.00	ea	1	\$	857.00
Cell Modem	\$	675.00	ea	1	\$	675.00
Display Keypad	\$	595.00	ea	1	\$	595.00
Modem Cable	\$	7.50	ea	1	\$	7.50
Antenna	\$	77.86	ea	1	\$	77.86
Solid State Relays	\$	46.46	ea	2	\$	92.92
Solar Panel 200 watt	\$	289.00	ea	1	\$	289.00
Solar Charger	\$	252.00	ea	1	\$	252.00
Solar Panel mount	\$	269.00	ea	1	\$	269.00
Wiring/Cable	\$	16.85	ea	1	\$	16.85
Lightening arrestor	\$	24.24	ea	1	\$	24.24
Gate Actuators	\$	19,422.00	ea	1	\$	19,422.00
Stems	\$	3,214.00	ea	1	\$	3,214.00
Bushing Stock	\$	66.78	ea	2	\$	133.56
Batteries	\$	117.90	ea	4	\$	471.60
Piano Hinges	\$	19.80	ea	1	\$	19.80
Battery Breakers Buss Bar br mounts	\$	55.50 127.99	ea	2	\$	111.00 255.98
Nema Enclosure	\$	276.77	ea	1	\$	255.98 276.77
Conduit - 1 inch PVC	\$	0.91	ea ft	120	\$	109.20
Conduit - 1 Inch PVC Conduit Connectors - miscelleneous pieces	\$	30.00	ea	120	\$	30.00
Flex Conduit	\$	75.00	50ft	1	\$	75.00
Paint	\$	31.99	gallon	2	\$	63.98
Steel for Walkway and Handrail	\$	1.044.08	various	1	\$	1,044.08
Miscelleneous materials	\$	200.00	various	1	\$	200.00
Subtotal-Materials		200.00		1	\$	30,283.34

	Computation					
Budget Item Description	\$/Unit	Unit	Quantity	Total Cost		
ENVIRONMENTAL AND REGULATORY COSTS \$	6,500.00			\$	6,500.00	
Subtotal-Environmental				\$	6,500.00	
OTHER EXPENSES						
Contingency Costs		5%		\$	1,514.17	
Subtotal-Other Expenses				\$	1,514.17	
Indirect Costs					\$0.00	
Total Project Costs				\$	42,824.42	

RON PLATT CHAIRMAN OF THE BOARD

BRIAN MCDEVITT VICE CHAIRMAN OF THE BOARD

ROBERT D. CARTER PROJECT MANAGER

THOMAS RITTHALER
ASSISTANT PROJECT MANAGER

APRYL GARDNER SECRETARY-TREASURER

MARY SUE CHASE ASSISTANT SECRETARY-TREASURER

BOISE PROJECT BOARD OF CONTROL

(FORMERLY BOISE U.S. RECLAMATION PROJECT)

2465 OVERLAND ROAD

BOISE IDAHO 83705-3165

OPERATING AGENCY FOR 167,000 ACRES FOR THE FOLLOWING IRRIGATION DISTRICTS

NAMPA-MERIDIAN DISTRICT BOISE-KUNA DISTRICT WILDER DISTRICT NEW YORK DISTRICT BIG BEND DISTRICT

> TEL: (208) 344-1141 FAX: (208) 344-1437

OFFICIAL RESOLUTION FOR WATERSMART GRANTS: SMALL-SCALE WATER EFFICIENCY PROJECTS FOR FY2019

WHEREAS, The U. S. Bureau of Reclamation is seeking proposals from irrigation districts who want to leverage their money and resources by cost sharing with Reclamation on small-scale on-the-ground projects that seek to conserve, better manage, or otherwise make more efficient use of water supplies.

WHEREAS, the Boise Project Board of Control desires to apply for funding through Reclamation's WaterSMART Grant Program;

NOW THEREFORE BE IT RESOLVED that the Board of Directors of the Boise Project Board of Control agree and authorize the following:

- The Board has reviewed and supports this proposal for modifying the Headwaters of the East Madden Canal with solar powered automation with connectivity to SCADA program.
- 2. The Boise Project Board of Control is capable of providing the amount of funding and/or inkind contributions as specified in the funding plan; and
- If selected for the WaterSMART Grant, the Boise Project Board of Control will work with Reclamation to meet established deadlines for entering into a cooperative agreement.
- 4. Bob Carter, Project Manager, has the legal authority to sign and enter into the agreement

Passed and adopted by the Board of Directors of the Boise Project Board of Control during its regular meeting on the 5th day of February, 2020.

Ron Platt

Chairman of the Board